

AGENDA Berwick Bank and Marr Bank

- 1. SSE Group and Renewables overview and vision
- 2. Berwick Bank and Marr Bank wind farms overview
- 3. Digital EIA focus data management, information events and reporting
- 4. Digital EIA Challenges and opportunities
- 5. Digital EIA progress to date and future vision



OVERVIEW OF THE SSE GROUP

Our vision is to be a leading energy company in a net zero world

Our purpose is to provide energy needed today, while building a better world of energy for tomorrow.

We create value for shareholders and society in a sustainable way through successful development, efficient operation and responsible ownership of energy infrastructure and businesses.





SSE RENEWABLES

A leading developer, owner and operator in the UK and Ireland

ONSHORE WIND

Operational c. 2,000MW Development c. 1,000MW

OFFSHORE WIND

Operational c. 600MW Development c. 6,000MW





HYDRO & PUMPED STORAGE

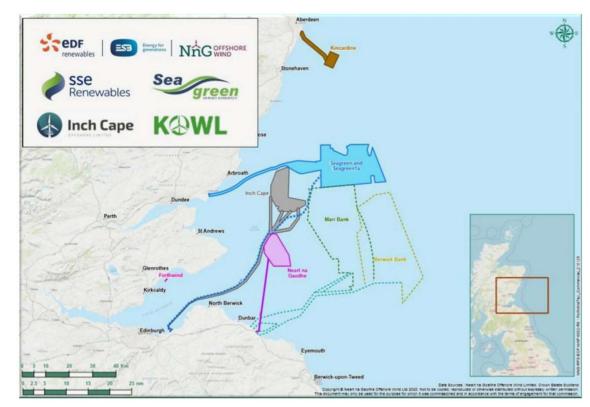
Operational c. 1,450MW Development c. 1,500MW





PROJECT OVERVIEW Berwick Bank and Marr Bank

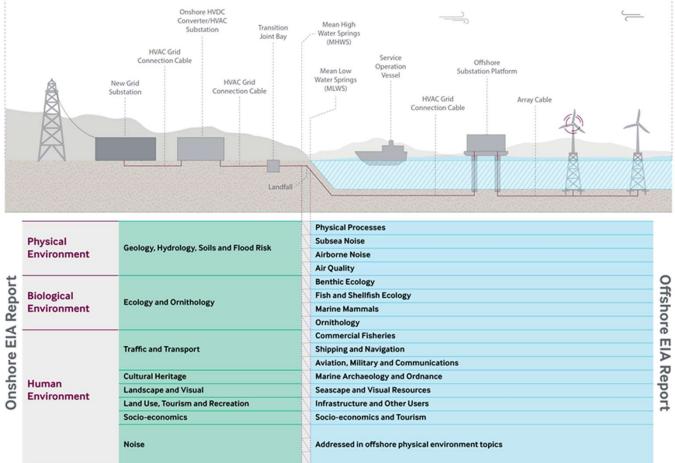
- Outer Firth of Forth
- Berwick Bank & Marr Bank (**up to 4.1GW**)
- Development area ~8 times size Glasgow City
- **10 %** of the UK Govt's 40GW by 2030
- 37 % of Scottish Govt's 11GW by 2030
- Consent Submission by 2022
- Operational by **2030**
- Growing team ~ 50 FTE
- Working with many environmental consultants: ITPE, RPS, Xodus, Hi Def and others



The area of MB & BB combined envelope is: 1442 sq. km Area of City of Edinburgh – 263 sq.km Glasgow City - 175 Sq.km



PROJECT OVERVIEW

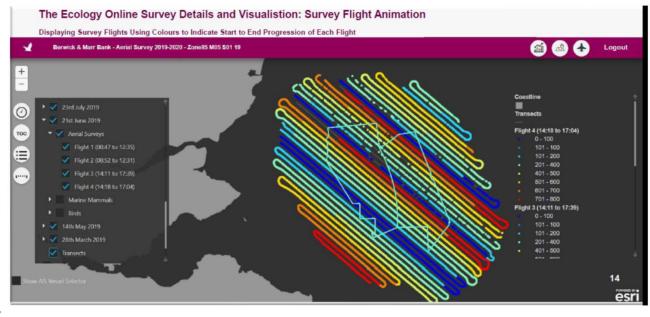






DIGITAL EIA

- Ornithology and marine mammals largest aerial survey in world - 30 million footage frames were recorded over two years!
- 'Osprey' interactive digital viewing platform by





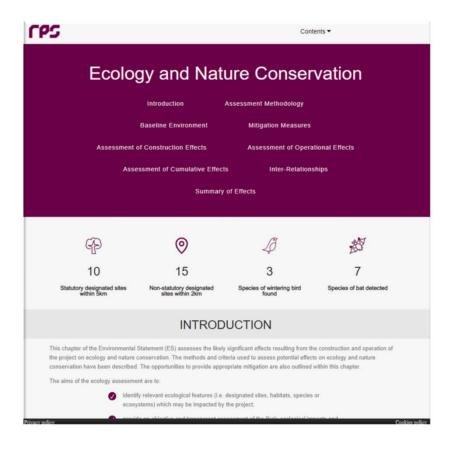


DIGITAL EIA



BIGITAL EIA

CPS	Contents 🕶	
Introduction		
Statutory Framework	Need for EIA	Content of ES
The Applicant	The Assessm	ment Team
This Environmental Statement (ES) has been prepared by Environmental Impact Assessment (EIA) process and acc hereafter as the 'project').		
The project site is located in England. The project site occ	cupies an area of approximatel	ely 30 ha. The project location is shown below.
The project would comprise the following:		
 dwellings up to two storeys in height and affordable housing (at 35% of the total housing provision) 		
🕐 natural greensapce		
demolition of existing buildings		
commercial development (including B1 use classes) and a single storey café		
a range of wider multi-user Public Rights of Way (PRoW) connections		
off site highway improvements		





DIGITAL EIA Challenges

- Data platforms and users many
- EIA reporting many software platforms, no standard
- Data scale, size, portability geophysical data 3.94TB!
- Accessibility is it accessible to all?
- Data security
- Duplication of effort in EIA reporting EIA regulations



-65 -63

-61 -60 -58

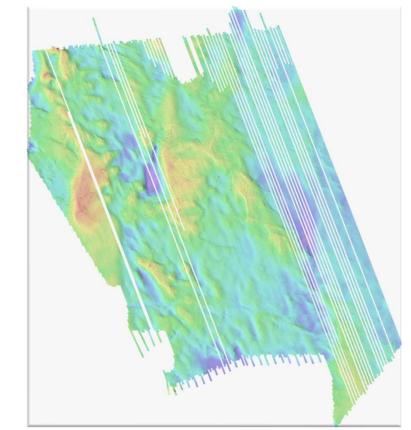
-56 -54 -52

-51 -49 -47

-45 -43

-41 -40 -38

-36 -34 -32



Bathymetry model from Geophysical Survey data – used to inform archaeology and benthic EIA surveys





- Interactive and easy to use EIA reports for all stakeholders
- Less environmental impact HS2 EIA 49,000 pages long, cost over £15,000 to print one copy
- Common, interactive data platform for many data sources and users
- Ability to more effectively use the EIA process throughout development design to reduce environmental effects





CONCLUSION Berwick Bank and Marr Bank – our digital EIA journey

- We have started and continue our journey with Digital EIA
- Virtual events, interactive data management and digital EIA reporting
- There are internal and external challenges with moving to a digital only EIA, not least project scale
- There are opportunities to work with stakeholders to present digital EIA in the right way
- Future goals include full digital EIA and thinking about common data platforms



THANK YOU

For More Information contact:-Louise.davis@sse.com

